Eight years of grazing on the Ruckowitzschachten qualitative and quantitative changes in the vegetation





Cornelia Straubingera, Patrick Schullerb & Lea Opitzc ^aDepartment of Nature Conservation and Research, Bavarian Forest National Park, Germany blnstitut of Geography, University of Augsburg, Germany ^cSchool of Geosciences, University of Edinburgh, United Kingdom



Fig. 1: The Ruckowitzschachten is a 17ha large grassland area in the high elevation of the Bavarian Forest National Park. Longterm grazing over centuries resulted in a high diversity of plants and animals such as Gentiana pannonica, Senecio subalpinuns, Decticus verrucivorus or Ichthyosaura alpestris.

Motivation

Grasslands in the higher altitudes of the Bavarian Forest National Park are biodiversity hotspots with large areas protected by the Fauna-Flora-Habitat directive. Since 2014, a grazing regime with cattle was reinstalled at (Fig. largest grassland 1), the Ruckowitzschachten, to imitate the traditional land use and conserve the grassland communities. A monitoring of the vegetation installed. Since the monitoring of endangered plants is part of the project "Flora of the Bohemian Forest" it was continued and evaluated within the project.

Qualitative changes

61 vegetation records provided insight in qualitative changes over eight years of grazing (Fig. 2). Grazing did increase the number of species moderately in semi-dry

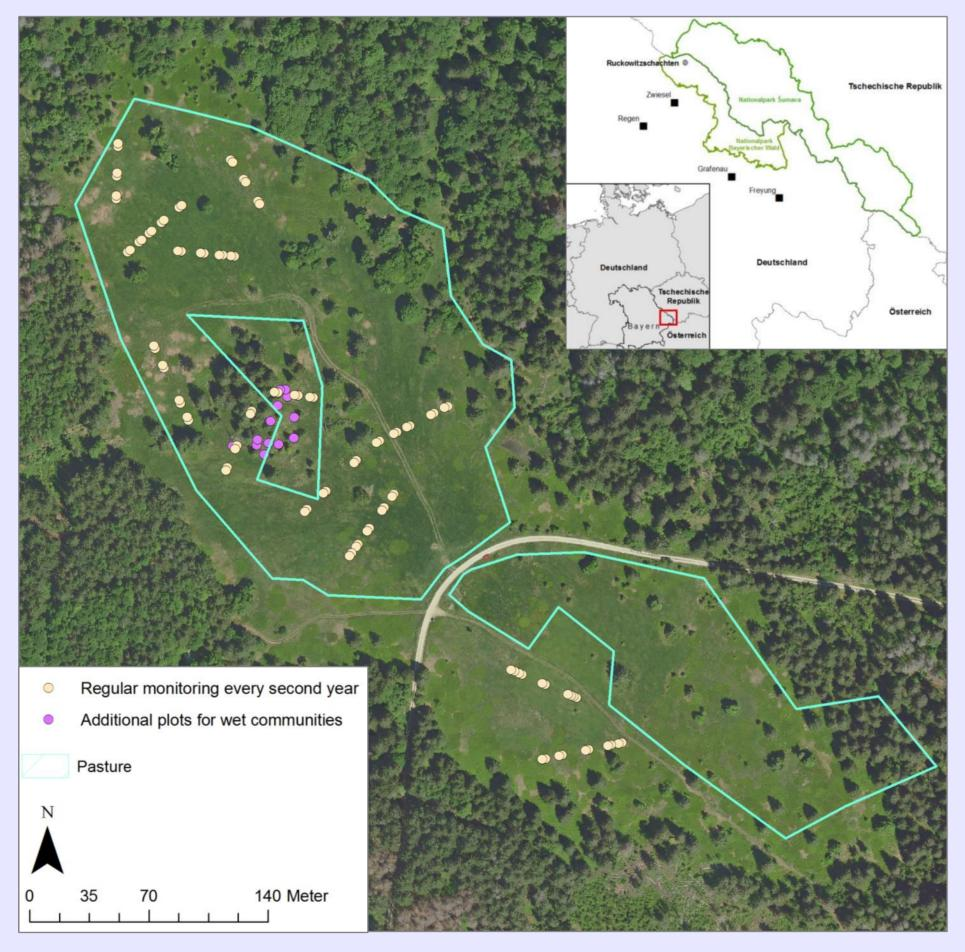


Fig. 2: Grazing was installed in 2014 by a LIFE-project. Around 10 cows of a tratidional cattle breed (Rotes Höhenvieh) feed there for around one third of the summer. To evaluate the management regime, plots outside and inside the pasture were installed.

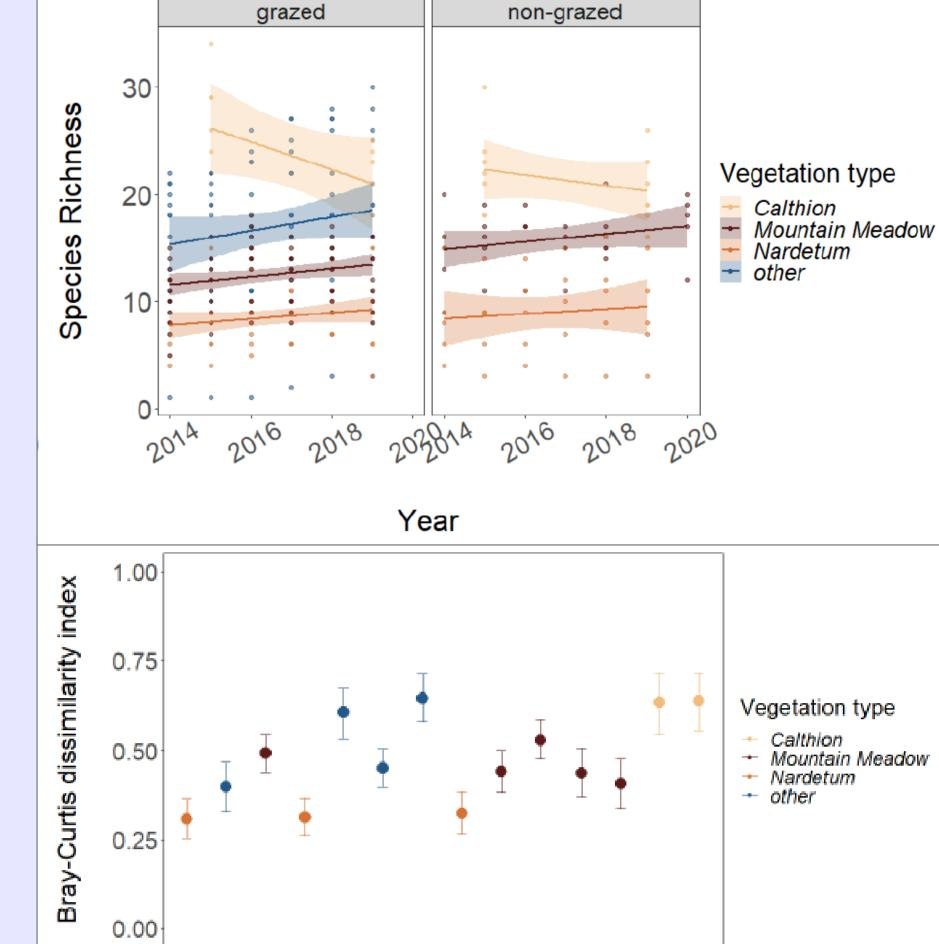
grasslands (*Nardetum*) and mountain meadows (Polygono-Trisetion) with around one plant (Fig. 3). This was our main priority since these grassland types are threatened and account for most of the pasture. Plots with wet meadows (Calthion) lost around five species in and outside the pasture, possibly due to extinction dept. The diversity of vascular plants did not change in Carex brizoides dominated stands, which was not eaten by the cattle. Furthermore, a moderate differentiation within the Nardetum and mountain meadows between grazed, mown and abandoned areas was revealed by an NMDS-ordination, supporting that the changes were induced by grazing.

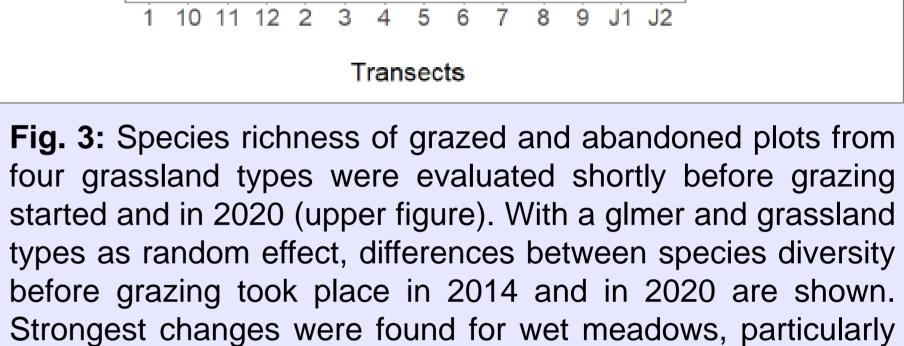
Quantitative changes

For a quantitative evaluation of changes in the vegetation, mapping from 2014 and 2021 was compared (Fig.4). The results revealed that areas with Vaccinium myrtillus-shrubs or trees increased around 3 and 5% outside the pasture, whereas the increase in the pasture was low. Hence, our grazing regime sufficiently keeps the landscape open. The area of mountain meadow increased in the pasture, as desired, but the area of *Nardetum* exhibited a decline. The loss can be attributed to the smaller pasture, were the land use intensity has to be increased in the future to avoid further succession and to generally increasing patches of Carex brizoides.

Outlook

After eight years of grazing we see positive changes in the quality and quantity of





in the Calthion.

endangered grassland communities, particularly the mountain meadows. in However, unfavorable effects like large areas of Carex brizoides and Vacciniumshrubs still linger and may need further manual encroachment or stronger grazing intensity to maintain the protected grassland habitats.

Changes 2014-2021 [%]

Pasture

-5.5

2.4

WINDMAIRER, TOBIAS (2015): Untersuchung zur

Vegetationsentwicklung auf den Schachten des

Nationalparks Bayerischer Wald. Master thesis.

OPITZ, LEA (2021): Influence of management

regimes on mountain grassland diversity in the

Bavarian Forest National Park. Bachelor thesis.

Vegetationsentwicklung auf einer Grünfläche in

den Hochlagen des Nationalpark Bayerischer

Wald nach Wiedereinsetzen der Beweidung.

PATRICK

Master thesis. University of Augsburg.

University of Regensburg.

University of Edinburgh.

SCHULLER,

Outside pasture

-3.1

-0.1

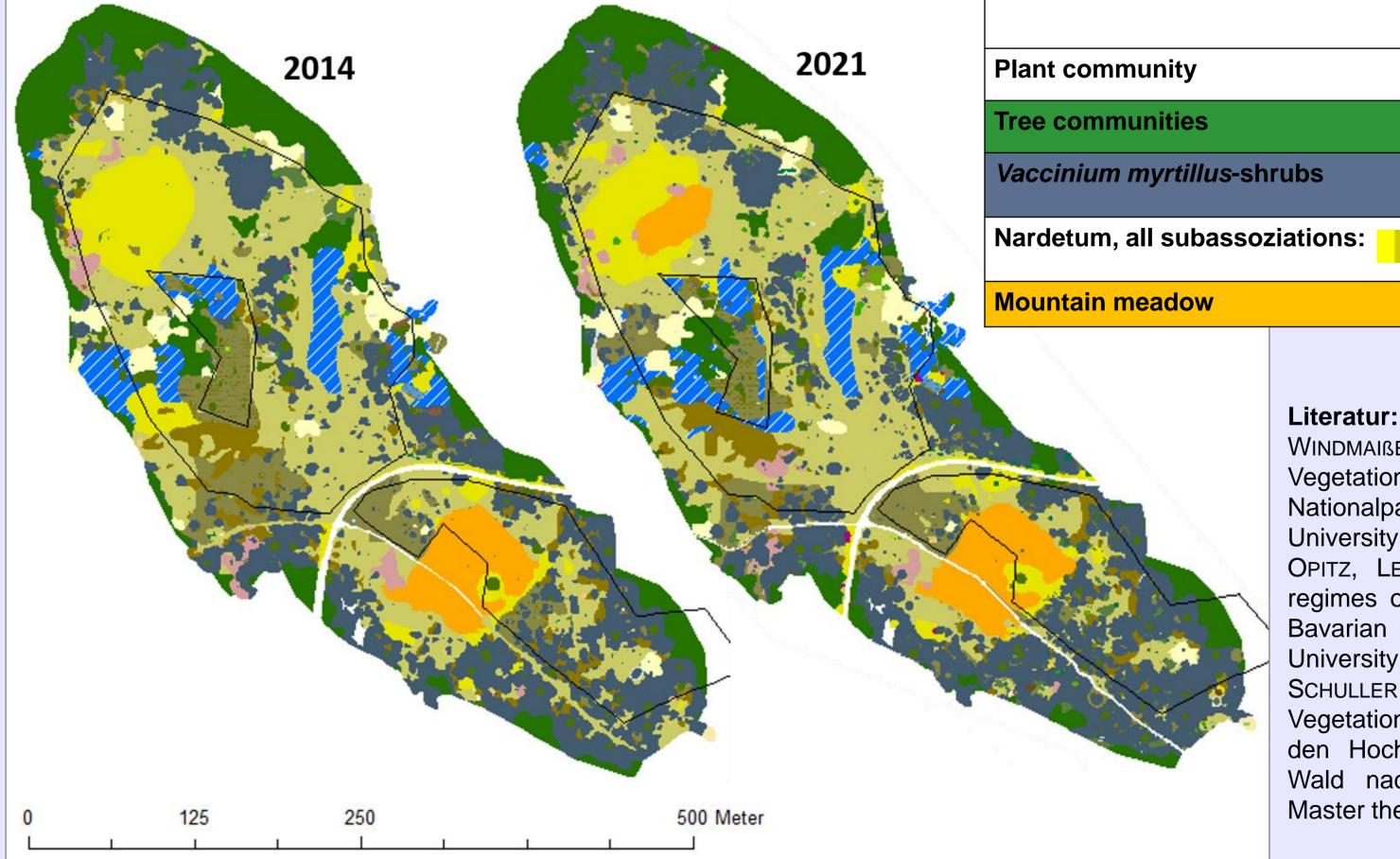


Fig. 4: Vegetation mapping from 2014 (Windmaißer, 2015) and 2021 (Schuller, in prep.) viualizes the quantitative changes in plant communities. A table summarizes the changes of

